

## For Government, OpenStreetMap is More than Excellent Data. It's a Transformation.

### Mikel Maron @mikel

This talk is not about

## Hard questions of use

## Domestic US use


**Professionalization of OSM** 

## And is about

# How government *may* be changing when exposed to OSM

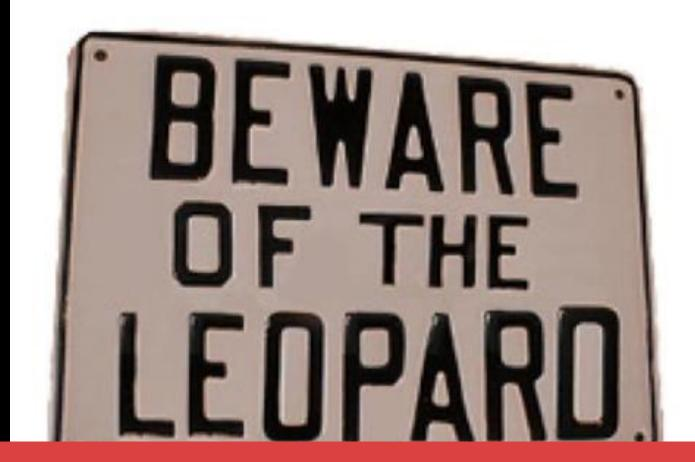






THE U.S. DIGITAL SERVICI

**Government Innovation** 



## Bureaucracy is real



### man\_made=silo

A storage container for bulk material, often grains such as corn or wheat


Overview Combinations Map Wiki Projects

### Geographical distribution of this tag



English	•		Data fro	m: 20	15-06-05 23:59	
Comparison	list (0 i	tem <del>s</del> )	Filter:	Not	filter	•
	XAPI	JOSM	Level0 E	ditor	O overbass	turbo

## Silos are real



## Front doors

Powells Clos



186 Maney

180 Maney Hill Road



## OpenStreetMap is People before Data

## ... a Stable, Dynamic, Complex Network



STATESA

USAID

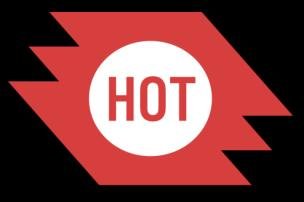
A THE PROVIDENCE

USAID

FROM THE AMERICAN PEOPLE

PEACE COAP









## Supporting but not Controlling



## Humanitarian Information Unit

IVIAL OIVE

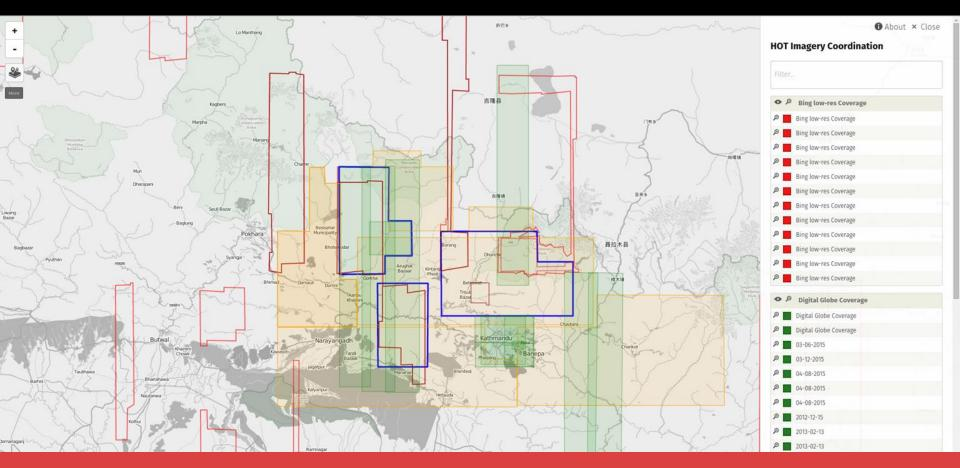
### **MAGERY TO THE CROWD**

Share 🖂 📑 😏 8+



Imagery to the Crowd (IttC) is part of the State Department's Humanitarian Information Unit (HIU). The HIU provides information to decision-makers and partners in preparation for and response to humanitarian emergencies worldwide, promotes innovative technologies and best practices for humanitarian information

## Imagery to the Crowd



## **Imagery Coordination**

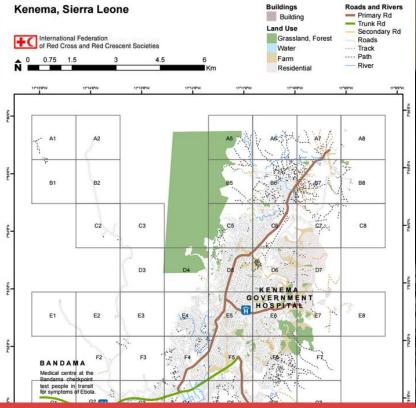
# MAP 🖓 GIVE

Drawing Our Resources Together

http://mapgive.state.gov/

.......

Public Diplomacy





## Ramallah #Map4Ebola

117907W

indew indew indew indew indew indew

Sources: OpenStreetMap (29th July), Africa Albers Equal Area Conic Projection, WGS 1984



## Lahore #Map4Nepal

### 16 - 22 NOVEMBER 2014



## GEOGRAPHY AWARENESS WEEK

http://osmgeoweek.org/



## **YALI Connect Camps**

### Anche tu puoi essere d'aiuto.

Mappa un qualsiasi posto nel mondo, anche se non sei mai stato lì.

I dati cartografici sono fondamentali per le missioni umanitarie e di sviluppo. MapGive aiuta i nuovi volontari ad imparare a mappare ed a farsi coinvolgere nelle attività on-line.




## http://mapgive.openstreetmap.it/



## MapGive in a Box



Mapping and MapGive Mapathons **Field Projects** Examples Logistics Resources



## MapGive on the Ground





En septiembre de este año llevaremos a cabo la primera conferencia State of the Map LatAm en Santiago de Chile.

Teniendo como referente la experiencia del State of the Map global de Buenos Aires del año pasado, buscamos reunir a la comunidad de mapeadores de Latinoamerica y el mundo, en un evento que nos permita compartir conocimientos, técnicas y experiencias comunitarias y empresariales en torno a OpenStreetMap.

Para mayores detalles sobre la ciudad, formas de llegar, el transporte dentro de ella, alojamientos y otros, puedes revisar el artículo en la wiki de OpenStreetMap.

El evento se realizará en los días anteriores al AbreLatam (7-8) y ConDatos (9-10), los eventos de Datos Abiertos más grandes de



### man\_made=silo

A storage container for bulk material, often grains such as corn or wheat

Overview Combinations Map Wiki Projects

### Geographical distribution of this tag



English	¥		Data fro	m: 20	15-06-05 2	3:59 010
Comparison	list (0 i	tem <del>s</del> )	Filter:	Not	filter	•
	XAPI	JOSM	Level0 E	ditor	<b>O</b> overp	ass turbo



**OSM Institutions** 

we map together let's work together Nepal Earthquake: Updating IDP Sites About Updating IDPSites IDPSite Tagging Example IDPSettlement IDPTent



#### **IDP** Settlement

Imprompts IDP-tettlements in urban areas are located in non build-up portions of a city. They can usually be identified by bright or ange or blue tents arranged in a non-linear tablion within open areas. Open areas usually consist of parks, school yards, a thietic fields, or other small open areas in a city.

An Area IDP settlement will usually have 5 or more tents. Create an area feature and trace the extent of the entire open area, this will allow for calculations of IDP space and can assist with the overall response.







## Tracing Guides https://github.com/hotosm/tracing-guides/



### Basket

For holding stories about how OSM is used in the wild.

Case Study: Humanitarian OpenStreetMap Team Implementation of a collaborative, crowd-sourced Geographic Information System for humanitarian aid and economic development.	APRIL 18, 2015
Volcano Mapping in Indonesia	APRIL 07, 2015
Using OSM to mitigate the impact of volcanic eruptions.	
The first French collaborative National Address Database is now on	line, and freely accessible.
On April 15th, Thierry Mandon, Secretary of State for State Reform and Simplification, inaugurated the launch of a collaborative and free French National Address Database, a pioneer of its kind.	MARCH 16, 2015
OSM for Malaria Eradication in Botswana	MARCH 01, 2015

Strategic Communications https://github.com/osmlab/basket

teach OSM

Teach OpenStreetMap Step by Step



Workflow

Prepare A Successful Mapping Assignment

#### **Case Studies**

Showcase OSM Use In Educational Settings

### What is TeachOSM?

TeachOSM is an online resource to assist educators at all levels to introduce open source mapping, on the OpenStreetMap platform to the classroom. Individual instructors can use the materials provided to develop assignments for their particular discipline and curricular needs.

This site provides the resources help instructors identify, assign, manage and grade a mapping assignment; this includes training documentation for both the instructor and students.

### What is OpenStreetMap?

### http://teachosm.org/

### OpenStreetMap response to the April 25 Earthquake in Nepal



On April 28th, a 7.8 magnitude earthquake stuck Nepar approximately 50 miles northwest of Kathmandu. With the coordination of Kathmandu Living Labs and the Humanitarian OpenSite edMap Team, a global volumer effort to map roads and buildings in the affected area is under way. OpenSiteedMap data is being used by the American Red Cross, the World Sank, and other organizations to support response and recovery activities in Nepal.

#### Read more: http://wiki.openstreetmap.org/wiki/2015\_Nepal\_earthquake

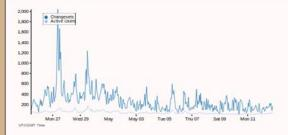
This site provides basic statistics describing the work of OSM volunteers in the response to this disaster. The data is based on hashtags used in changet comments and therefore undercounts the total amount of contributions occurring at this time.

This site is no longer tracking live editing statistics. We thank you for all the hard work done in this unprecedented response effort.

### **User Contributions**

In the month following the earthquake, over 5,055 mappers made more than 111,683 edits to the map. At least 3,544 of these mappers were new to OpenStreetMap.

### **Changesets Per Hour**



### Initial HOT Task Tag Counts

		Metric		
Roads	Buildings	Ways	Total Changesets	
These impressive numbers represent just the initial HOT tasks	created for the response.			



http://mapgive.state.gov/events/mapoff/



White House Mapathon May 21, 2025

> FARMA ADDOCT Agenda

Adultation from Opport Galaxymous and Amore Office of Science and Technology Tolle

ig Remarks

Smith

lef Technology Officer and Assistant to the Pres

and Organist Official and Organity Percenters to the President

Summer Tot. Department of State

at are we mapping today?

son Wilder Department of States

vis Goranson 5. Department of search stry hid in a Fach



### Talking About Doing vs. Doing! #whmapahton

### [osm-institutions] RESULTS: MAPOFF After Action Review (11)

### Chad Blevins

To Chad Blevins

Hello everyone,

Please find compiled notes from the #MapOff After Action Review. Several core topics have cross cutting themes so there is intentional redundancy in the Lessons and Actions section, take a look and add/edit as you see fit.

A logical next step is to focus on the Actions section. There is a mix between items we should look into immediately, and others to reference before the next mapathon/mapoff. Listed below are the top 5 topics we spent the most time talking about.

- · GitHub tracing guide: clean up repo and continue planned enhancements.
- Image off-set: find solution to NextView/DG problem and create guidance for working with off-set imagery.
- iD editor: communicate ideas with Mapbox team, some items we know are in beta testing.
- Metrics: continue to develop system, could use a D3 coder.
- Communications: meeting hosted by Peace Corps 4/16.

After the meeting last week Mike Mann and I tested a few IP addresses on computers in the GWU Lab. We found they each have a unique IP which is likely why GWU has never been affected by the IP throttle. Something to think about as we plan future events.

I wanted to thank everyone again for your feedback with the review. Looking forward to future collaboration and seeing some folks at the Strategic Comms meeting tomorrow.

Cheers,

### After Action / Learning



Apr 15 🔺



Q

Main page

Contents **Eeatured** content Current events Random article Donate to Wikipedia Wikipedia store Interaction Help About Wikipedia

### List of United Nations organizations by location

From Wikipedia, the free encyclopedia

#### While the secretariat of the United Nations is headquartered in New York, its many bodies, specialized agencies and related organizations are situated in other parts of the world, particularly in Europe:

C	Contents [hide]
1	Europe
2	North America
3	South America
4	Africa
5	Middle East
6	Asia
7	References
8	See also

Tools What links here Related changes Upload file Special pages Permanent link Page information Wikidata item Cite this page Print/export Create a book Download as PDF Printable version ¢. Languages

Community portal

Recent changes

Contact page

Bahasa Indonesia க மிழ் #Edit links

Content	[hide]
1 Europe	
2 North A	merica
3 South /	merica
4 Africa	
5 Middle	East
6 Asia	
7 Refere	ces
8 See als	
• Austri	
• Vie	nna
	Comprehensive Nuclear-Test-Ban Treaty Organization Preparatory Commission
	International Atomic Energy Agency
	Office for Outer Space Affairs
	United Nations Commission on International Trade Law
	United Nations Industrial Development Organization
	United Nations Office at Vienna
	United Nations Office on Drugs and Crime
	United Nations Depted Administration

- United Nations Postal Administration
- · United Nations Scientific Committee on the Effects of Atomic Radiation
- Denmark

### **OSM** Institutions Expansion



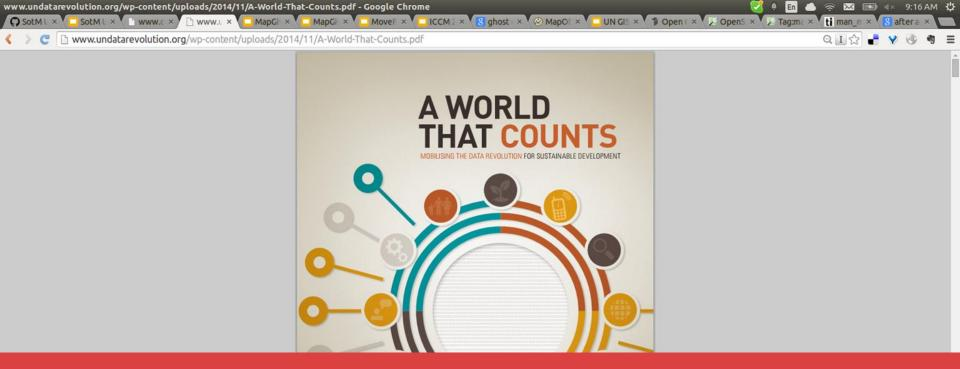
The Palace of Nations. The United Nations Office at Geneva (Switzerland) is the second most important UN centre, after the United Nations Headquarters.

# Open Government Partnership

#### SECOND OPEN GOVERNMENT NATIONAL ACTION PLAN FOR THE UNITED STATES OF AMERICA

5. Promote Innovation Through Collaboration and Harness the Ingenuity of the American Public United States Department of State Open Government Plan

"The Department is implementing .. new flagship Open Government initiatives: Innovating with Geographic Data, which includes the Imagery to the Crowd"



Sustainable Development Goals and UN Data Revolution "Fostering and promoting innovation to fill data gaps"


#### Anche tu puoi essere d'aiuto.

Mappa un qualsiasi posto nel mondo, anche se non sei mai stato lì.

I dati cartografici sono fondamentali per le missioni umanitarie e di sviluppo. MapGive aiuta i nuovi volontari ad imparare a mappare ed a farsi coinvolgere nelle attività on-line.



# MapGive as a model commitment for other countries



#### Intermediaries





#### Get together and work together


#### Go where you aren't supposed to be

## Pretend it already works that way

# Love the Process

### There is a hunger for real stuff







#### Thanks! Mikel Maron @mikel http://mapgive.state.gov/ @mapgive